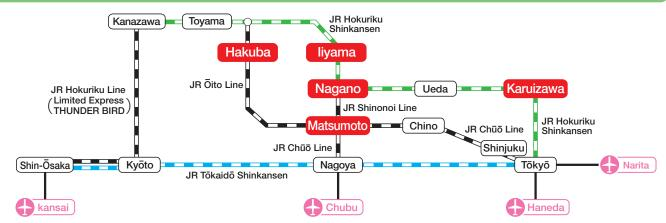
Focusing mainly on Nagano Prefecture Regional Map

Nagano Prefecture, where the 1998 winter Olympics were held, is located in the center of Japan. It is connected to Tokyo in the southeast, Nagoya in the southwest, and also to Kyoto and Osaka. To the northeast you can get to Niigata, and to the northwest, you can get to Toyama and Kanazawa. It is extremely convenient to get to any major region of Japan by railroad, or highway bus. From here, you can visit all of the major sightseeing area, and enjoy your visit to Japan.

Getting to Nagano



On-line Booking Hotel/Ryokan & Tour with information in Japan



CLICK !



JTB-Affiliated Ryokan & Hotels Federation



*The information in this pamphlet is current as of February 2019.



Toyama

Hakuba

Omachi,Ogizawa

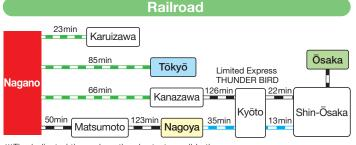
Kyoto

Kamikochi

Nagoya

Osaka

NAGANO AREA



*The indicated times show the shortest possible times

Sightseeing guide



Sakurazutsumi along the Chikumagawa **River embankment (Obuse)**

600 Yaezakura "Ichiyo" trees have been planted along 4 km at a place called Sakurazutsumi along the Chikumagawa River near Obuse bridge. This type of cherry tree, Yaezakura, blooms later. They are in full bloom around the golden week holiday period every year.

Nagano Nagano Railway Station Approx. 29 minutes Station Approx. 25 minutes River embankment



Since its grand opening in 1964, this has been a very popular destination to come and observe up close the interesting behavior of native Japanese monkeys. In 1970, the American magazine called LIFE reported on these monkeys who love to use the natural hot springs to bathe, making it famous around the world. Recently, the number of foreign visitors is increasing.

Nagaden Bus Nagano Station Snow Monkey Park Approx. 47 minutes



Hakuba

The common attractions to ski resorts in the Hakuba area are the quantity and quality of the snow. Once you've had the chance to ski on the powder snow here, you'll want to come back to Hakuba again, and again.

Alpico bus Approx. 1 hour and 10 minutes Nagano_ Station



Kenrokuen (Kanazawa) Kenrokuen has been designated as a special scenic spot of Japan, located in Kanazawa City, Ishikawa Prefecture. With a size of approximately 11.7 hectares, this can be counted as one of Japan's three great gardens, along with Korakuen in Okayama City, and Kairakuen in Mito City.

Nagano JR Hokuriku Shinkansen Kanazawa Taxi Station Approx. 66 minutes Station Approx. 10 minutes Kenrokuen



Joshinetsu, Kanetsu Expressway

Tokyo(Shinjuku,Ikebukuro)

Tokyo Disney Resort®

Narita international Airport

Niigata

Nozawa-Onsen

Shigakogen

Fruit (Suzaka)

Express Highway Bus/Express Bus Hokuriku Expressway

Nagano

Chuo Expre

Meishin

Expressway

sway

Joshinetsu Expressway

[Shinshu Fruit Paradise] Shinshu Suzaka, a town fragrant with history and nature is Shinshu's oldest fruit production area. Here, you can enjoy the most delicious grapes in season, and pick your own apples.

Nagano Station HHHHHHHHHHH Suzaka Station Each Farm



Shirakawa-go

World Heritage Sites, the Historic Villages of Shirakawa-go and Gokayama, are a very popular place to visit in Shirakawa-go. This is a must-see sightseeing spot. Here, you can see many traditional, A-frame homes that will give you a sense of being close to Japanese history. This is particularly magical in the snowy, winter months.

Nagano JR Hokuriku Shinkansen Kanazawa Shirakawa-go Line Station Approx. 66 minutes Station (Some require reservations: Approx. 1 hour and 45 minutes) Shirakawa-go

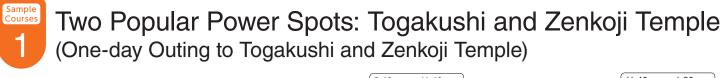


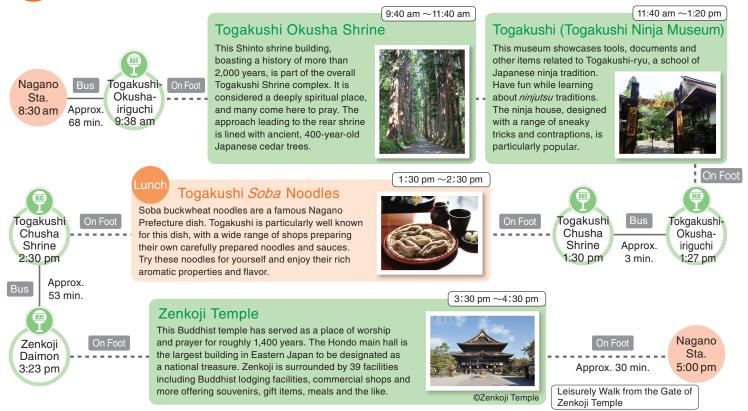
HOTEL NAGANO AVENUE **TEL**: +81-26-223-1123 URL : https://www.japanican.com/en/hotel/detail/5123022/ 長野 東急REIホテル REI TEL: +81-26-223-1090 URL : https://www.japanican.com/en/hotel/detail/5123037/

*The information in this pamphlet is current as of February 2019.

[⊗] All photos are images

Nagano Area Sample Courses





Spring Art Journey: Visit Museums and Experience History (One-day Outing to Suzaka and Obuse)

9:38 am ~11:30 am

Nagano Sta. Nagaden Train Line 9:00 am Approx. Taxi 10 min. Suzaka Stn. Approx. 9:30 am

8 min.

Course

Chie Koike Collection THE WORLD FOLK MUSEUM: Suzaka Art Park Thirty-level Hina Doll Display Hina dolls are used to celebrate the birth of a girl in Japan, and 1,000 such dolls are displayed here on a 6-meter (20-foot) tiered

stand, A total of approximately 6,000 dolls, dating from the late Edo Period (19th century) through to the present day, are showcased in the park's three facilities.

Period: generally from January to April Source: Suzaka City Tourist Association



Tanaka Honke Museum:

Tour an Extravagant Merchant's Residence This wealthy merchant's residence belonged to the

Tanaka family and dates back to the Edo Period (1600-

1868). Visitors can view actual clothing, lacquerware, toys and more once used by the Tanaka family during the Edo Period, all collected here in one place and exhibited by item type.



On Foot

11:30 am ~1:00 pm

1:00 pm ~2:00 pm 'Tachibana Bento" Meal Set (Tanaka Honke Museum) This bento boxed meal set features foods that were often eaten in the Edo Period, when the Tanaka family Suzaka Obuse ***** resided here. Enjoy genuine Japanese cuisine while Stn. Stn. 2:20 pm 2:10 pm Approx. gazing out at the Japanese landscape garden and it's Approx. 5 min. changing seasonal scenery. Customers have the option 10 min. On Foot of using Edo Period tableware as well. 2:20 pm ~4:30 pm

Hokusai Museum

This art museum exhibits hand-painted works by Katsushika Hokusai, a world-famous ukivo-e woodblock print artist.

The main hall's ceiling features a large work by celebrated artist Katsushika Hokusai, one of his later works titled Chinese Phoenix Glaring in

Ganshoin Temple

Every Direction ©Ganshoin Temple

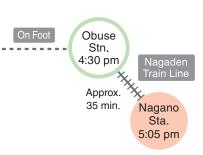


Floral Garden Obuse

Enjoy season flowers in this garden as they change

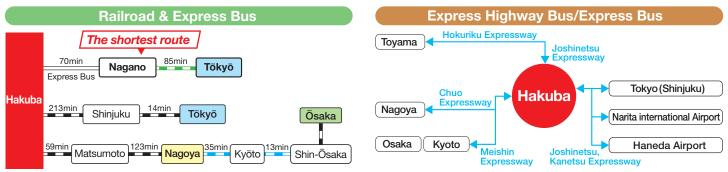
throughout the vear.







HAKUBA AREA



*The indicated times show the shortest possible times

Sightseeing guide



Happoone Ski Resort Where the Nagano Olympics were held; Proud of its highquality JAPOW (powder snow) and the overwhelming view of the northern Alps World-class big slopes.

Village bus or taxi, and others Happoone Ski Resort Hakuba Station Approx. 10 minutes by taxi



Northern Alps (Ushirotateyama Range) trekking Authentic mountain climbing on Mount Shirouma , Mount Karamatsu, and Mount Goryu, which are included in the 100 Famous Japanese Mountains, to light trekking along the Tsugaike Natural Garden or Happoone nature walks you'll enjoy mountaineering that fits your level and likes.

or taxi, and others Each Sightseeing Spot Hakuba Statior



Glamping Feel the grand nature of Hakuba with your five senses. Snow Peak cooperates to tow you to hotels in the Vicinity.

Special luxurious programs that can only be experienced here - for lodging, cuisine, and other activities. Village bus, on foot, or taxi, and others

Hakuba Station

Each Facility



Fun summer activities including rafting and mountain biking, and others In summer, we recommend spending your days on the river rafting or canoeing and other activities. This offers an authentic mountain bike course like that used in international competitions, on Hakuba Iwatake. Everyone from beginners to the advanced rider can enjoy the course.

Hakuba Station ^{Village bus, on foot, or taxi, and others} Each Facility

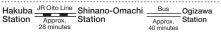


Hakuba Natural Hot Springs Here, you can enjoy any one of six hot springs, or the many day-trip bathing facilities or foot baths. There are numerous natural hot springs located throughout the village. With high alkali levels, these hot springs are wellfavored for giving you smooth skin.

Village bus, on foot or taxi, and others Hakuba Station Each Hot Spring Site



Tateyama Kurobe Alpine Route One of the few mountain sightseeing routes in the world piercing the northern Alps range at an elevation of 3,000 m. Get your fill of the grand scale of nature spreading far and wide above the clouds by riding the cable cars.



HOTEL INFORMATION 白馬 東急ホテル Hatel de La Neige Hakuba Mominoki Hotel 畿 HAKUB/ **•••** +81-261-72-3001 **•••** +81-261-72-7111 TEL: +81-261-72-5001 URL : https://www.japanican.com/en/hotel/detail/5229001/ URL : https://www.japanican.com/en/hotel/detail/5229041/ URL : https://www.japanican.com/en/hotel/detail/5229040/

⊗ All photos are images



Hiking and Relaxation Course

Hakuba Sta. 8:30 am

10 min.

Approx. 10 min.



Happo Ridge Hiking

This roughly 2-kilometer (1.2-mile) hiking trail is surrounded by blossoming alpine vegetation. Gaze out at the Northern Alps while hiking to the Happo Pond at an elevation of 2,060 meters (6,759 feet)

20–30 min. (each way) by gondola and lift Gondola roundtrip ticket: ¥2,900 Activity time: approx. 4 hours

The Village of Hakuba is filled with restaurants offering delicious soba buckwheat noodles.

Soba Noodle Restaurants



Taxi Approx. 10 min.

8:40 am ~12:40 pm

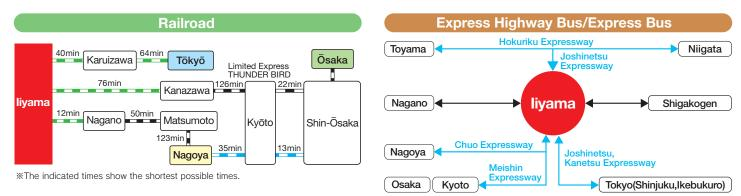
(Actual meal appearance may differ) 2:00 pm ~3:50 pm **Kitaone Highland** This resort and its gorgeous views are easily accessible using a single lift. Enjoy looking out at the Northern Alps from Kitaone Highland at an elevation of 1,200 meters (3,937 feet) while taking a Approx. stroll, enjoying Mother Nature, and soaking your feet in a hot spring. 10 min. The Kitaone Highland lift ride is 10 minutes each way.

Gondola round-trip ticket: ¥1,200

Hakuba Sta. 4:00 pm



IIYAMA AREA



Sightseeing guide




Noiiriko Lake

Known for its fossil excavation of the Naumann elephant, and as an international summer resort. Here, you can enjoy cruising on a sightseeing boat, canoeing, board sailing, and other lake sports, and in the winter months, smelt fishing. There is something for everyone, year-round.

Iiyama JR Ilyama Line Toyono Kitashinano Line Kurohime Bus Nojiriko Station Approx. Station Approx. 21 Minutes 21 Minutes 13 Minutes



Nozawa Hot Springs Located at the farthest point north in Nagano Prefecture, this town boasts that 1,700 L of hot water springs from as many as 38 sources 13 outdoor hot springs located in the hot spring town flow out 100% natural hot spring water







Host to many foreign visitors who have come to see up close the interesting behavior of native Japanese monkeys. Come in the winter to watch the Japanese

snow monkeys bath and warm up in the hot springs. Bus

liyama Station Approx. 35 minutes = Snow Monkey Park



Toqakushi Shrine The Kan'nagara Gate in the path to approach the shrine - a symbol of Togakushi Shrine - is lined with trees said to be 400 years old. This area is famous as a power spot in Shinshu. Iiyama ^{JR Hokuriku Shinkansen} Nagano Bus Togaku

Iiyama JR Hokuriku Shinkansen Nagano Bus Station Approx. 12 minutes Station Approx. 68 minutes — Togakushi

liyama Taxi Station Approx. 60 minutes Togakushi



Shinetsu Trail

Walk the ridge of mountains at elevations around 1,000 m, and set out on the 80-km long trail along Satoyama where people live with the forest. Take a walk through the expansive Buna no mori to attain a wonderful feeling that rests your body and mind.

Bus (Nabekura Kogen Mori no le) liyama _ Station Approx. 30 minutes Shinetsu Trail

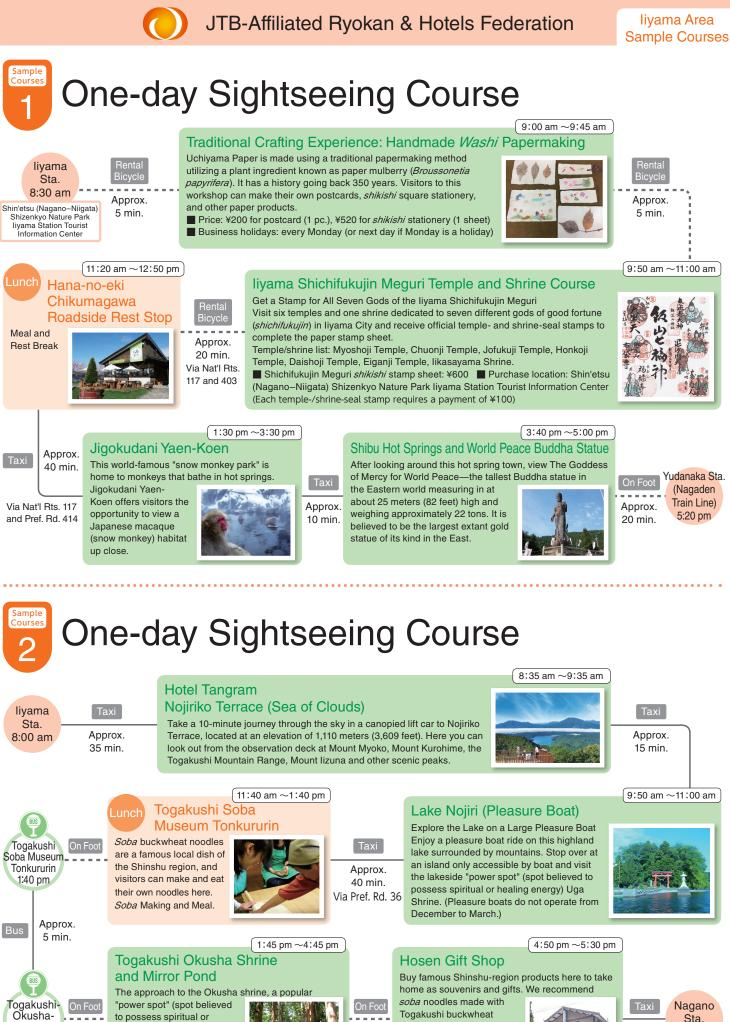


Nabekura Kogen

The natural Buna forest expanding to parts of the Nabekura mountains has been selected at the top rank of the Prefecture's Natural Hyakusen. This forest is loved and protected by the local citizens.

Bus liyama Station Approx. 45 minutes Nabekura Kogen Mori no le





healing energy) area, is lined with more than 200 huge Japanese cedar trees surpassing 420 years of age.

iriguchi

1:45 pm

Approx.

5 min.

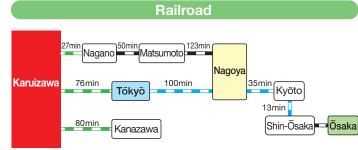
flour, as well freshly made Togakushi Secchushu sake brewed in the snow on the Togakushi Shrine grounds.

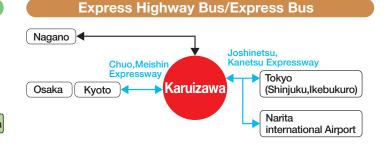






KARUIZAWA AREA





*The indicated times show the shortest possible times.

Sightseeing guide



Important Cultural Property Former Mikasa Hotel This is a wooden model of the pure western style in the late Meiji period, the design and construction of which was implemented by Japanese people. In May, 1980, this was designated to be an important cultural property. You can still visit and tour this structure.

can still visit and tour this structure. Karuizawa <u>Taxi</u> Important Cultural Property Station <u>Approx. 15 minutes</u> Former Mikasa Hotel



Kumobaike Lake offers the beauty of nature through the four seasons. It is known as a famous destination in Karuizawa for its new green leaves in spring that reflect on the water, and the dynamic colors of the fall.

Karuizawa Station Approx. 10 minutes Kumobaike Lake



Karuizawa - Prince Shopping Plaza Shopping mall that expands into a wide area at the south exit of Karuizawa Station In an abundantly natural location, this offers outlets of famous brands, interiors, miscellaneous, and outdoor. Approximately 240 various types of shops are located here.

In Front of Karuizawa Station



Hiroshi Senju Museum Karuizawa Art museum where you can enjoy the works of the worldfamous artist Senju, along with nature.

Karuizawa Taxi Station Approx. 10 minutes Hiroshi Senju Museum Karuizawa



Similatio Fails Several hundred streams of ground water fall like white thread over the curved boulders that are 3 m in height and 70 m wide wrap visitors in a sense of coolness. They say that the minus ions produced here have a healing effect.

Karuizawa Station Approx. 40 minutes Shiraito Falls



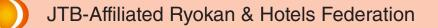
Former Karuizawa Ginza Former Karuizawa main street All around you, you can find private lodges, and historical buildings. There are hours of fun to be had here.

Karuizawa Station Approx. 5 minutes



[※]All photos are images.

*The information in this pamphlet is current as of February 2019.



Karuizawa Area Sample Courses

Experience Shinshu History and Culinary Culture



ourse

Kumanokoutaijinja (Shrine) Situated at an elevation of 1,200 meters (3,937 feet), this unusual shrine's

grounds are split down the middle by the border dividing Nagano and Gunma Prefectures. To the left behind the Honden main shrine is a 1,000-year-old Japanese linden tree, considered a sacred Shinto tree thought to bring good fortune and success in matchmaking endeavors.



Car Approx. 20 min.







JTB-Affiliated Ryokan & Hotels Federation

Hakuba

Takayama

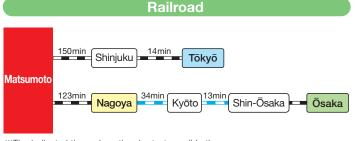
Kamikochi

Nagoya

Osaka

Kyoto

MATSUMOTO AREA



*The indicated times show the shortest possible times.

Sightseeing guide



Matsumoto Castle (Matsumoto City) Built in the 16th century, Matsumoto Castle is Japan's oldest castle and has been designated a National Treasure. Climb the stairs to the top for a striking panoranic view of Matsumoto and the surrounding Japan Alps.



Kamikochi is a mountain resort located in the heart of the Japan Alps. Due to its breathtaking scenery of snowcapped mountains and clear blue water, it is a favorite among nature-lovers and a great place for a hike.

Matsumoto Matsumoto Electric Railway Station Approx. 30 minutes Station Station

Approx. 65 minutes



Chuo Expressway

Tokyo(Shinjuku)

Tokyo Disney Resort®

Narita international Airport

Express Highway Bus/Express Bus

Matsumoto

Chuo Expresswa

Meishin Expressway

> Nawate Street (Matsumoto City) Experience Matsumoto's history as a castle town and take a stroll down the many quirky antique stores and authentic candy stores of Nawate Street to get a feel of what a shopping street of the Edo period was like.



Daio Wasabi Farm (Azumino City) The Daio Wasabi Farm is the largest wasabi farm in Japan and popular among people from all over the world. The on-site shops serve many interesting wasabi-flavored products such as wasabi ice cream and wasabi beer.

Matsumoto Station Approx. 17 minutes Hotaka Station



Matsumoto City Museum of Art (Matsumoto City) Matsumoto's Museum of Art is filled with various pieces of modern art and features major art works of the world famous Matsumoto-born artist Yayoi Kusama.

Matsumoto On foot Station Approx. 12 minutes

HOTEL INFORMATION



Norikura Highlands (Matsumoto City) Norikura Highlands is a large scenic plateau at the base of Mt. Norikura, the 10th highest mountain in Japan. It is most famous for its huge walls of snow that you can see in late-spring which can reach up to 10 meters. Matsumoto Station Approx. 30 minutes Station

Approx. 47 minutes Norikura Kogen (Highlands)



URL : https://www.japanican.com/en/hotel/detail/5192087/





"Special Natural Monument."

JTB-Affiliated Ryokan & Hotels Federation

Matsumoto Area Sample Courses

Approx.

45 min.

Тахі

Matsumoto Sample Sightseeing Course

Lodging Place 8:00 am	Тахі
	Approx. 50 min.

Courses

The highland Kamikochi area served as inspiration for the story of literary great Ryunosuke Akutagawa's novella *Kappa*.Road traffic restrictions on personal automobiles are in place here to help protect the natural environment. Along your journey, stop for a rest and look down the sheer, 155-meter (509-foot) face of the Nagawa Dam while enjoying the seasonally changing natural scenery of the mountainous Kamikochi region.



8:50 am ~9:00 am

Taxi Approx. 50 min.

Courses

Stop for a break at the Fuketsuno-sato Roadside Rest Stop on your return journey. Seasonal fruits and vegetables can be purchased here.



Entrance to Nawate-dori Taxi Road On Foo Approx. 50 min. 3:45 pm

caused lava and mud flows to stop the Azusa River.

Kamikochi (Accessible April 27–November 15) Taisho Pond to Kappa-bashi Bridge (Approx. 4 km, 80 min. one way) Kamikochi is one of Japan's greatest natural treasures. It has been officially designated as both a "Special Place of Scenic Beauty" and a

Kappa-bashi Bridge, set against the backdrop of the Hotaka Mountain Range, is a popular photo spot. Taisho Pond was formed in 1915 (the fourth year of the Taisho era) when the volcanic eruption of Mount Yake

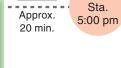
3:45 pm ~4:30 pm) National Treasures: Matsumoto Castle and Former Kaichi School Enjoy the uniquely pleasant, old-fashioned feel of this castle town as you explore on foot, visiting Matsumoto Castle (a national

Kappa Bashi / Bridge

treasure) as well as the Former Kaichi School (also designated as a national treasure in 2019).



astle Former Kaichi School



Matsumoto

Taisho Ike / Pond

Matsumoto Sample Sightseeing Course

